

Meriwether Lewis

Courtesy of Independence National Historical Park



Bob Bergantino and Ginette Abdo

. . . the limestone appears to be of an excellent quality of deep blue colour when fractured and of light led colour where exposed to

Servis and Clark in Montana

Three Forks of the Missouri



the weather. it appears to be of a very fine gr[a]in and the fracture like that of marble.

Note the "light led colour" of the weathered limestone.



The "deep blue colour" is characteristic of a fresh limestone surface.

The limestone Lewis described is part of the Mission Canyon Formation, upper member of the Madison Group limestones. Notice the difference in color that Lewis observed between the weathered and unweathered (fresh) pieces of the limestone.

... we arrived at 9 A.M. at the junction of the S.E. fork of the Missouri and the country opens suddonly to extensive and beatifull plains and meadows which appear to be surrounded in every direction with distant and lofty mountains; supposing this to be the three forks of the Missouri I halted the party on the Lard. shore for breakfast and walked up the S. E. fork about ½ a mile and ascended the point of a high limestone clift from whence I commanded a most perfect view of the neighbouring country.




From the top of this "high limestone clift", commonly called "Lewis' Rock," he had a excellent view of the Gallatin, Madison, and Jefferson rivers; the extensive plains surrounding them; and the snowcapped peaks of the Bridger, Gallatin, Madison, and Tobacco Root ranges.

Faulting in western Montana during the early and middle Tertiary Period (55–20 million years ago) raised some blocks of the earth's crust and down-dropped others. Sediments from the raised blocks (now the mountain ranges) washed into the down-dropped blocks (intermontane valleys), partly filling them to form the "extensive plains" that Lewis described.

... between the middle and S. E. forks near their junction with the S.W. fork there is a handsom site for a fortification it consists of a limestone rock of an oblong form; it's sides perpendicular and about 25 ft high except at the extremity towards the middle fork where it ascends gradually and like the top is covered with a fine terf or greenswoard. the top is level and contains about 2 Acres. the rock [r]ises from the level plain as if it had been designed for some such purpose.

The limestone rock Lewis described, called Fort Rock, is a broad outcrop of Mission Canyon limestone. This generally flat-topped feature is 2800 feet long by 800 feet wide and rises a little more than 40 feet above the floodplain. The long axis of the outcrop trends southwest—northeast, approximately paralleling a thrust fault (from the mountain-building episode). The Gallatin River forms the eastern boundary of the feature, separating it from Lewis's Rock.





Courtesy of Independence National Historical Park

Madison River
Lewis's "Middle Fork"

Gallatin River
Lewis's "SE Fork"

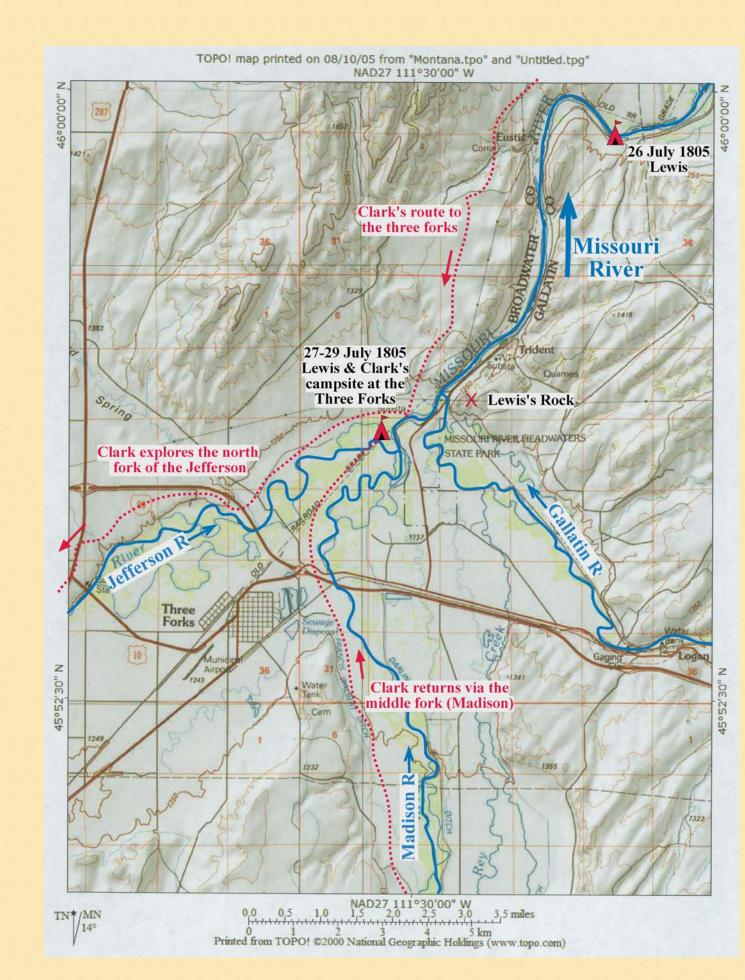
Fort Rock

Missouri River
(Madison & Jefferson)

Fort Rock

The above image is looking southwest from Lewis's Rock. The three rivers have shifted course many times since 1805. To-day, where the Madison and Jefferson forks meet the Missouri River begins, joined a short distance downstream (to the right of the photo) by the Gallatin River.

Lewis set up camp on the Jefferson just upstream from its junction with the Madison River. Convinced that the Three Forks was an essential point in the geography of the western part of North America, he wanted to take celestial observations to obtain its latitude and longitude. The party camped here for three nights before ascending the Jefferson River.



Three Forks area

the mountains stood miles from the river. In this wide valley on July 22, 1805, Sacagawea recognized a place where her Shoshone relatives dug a white soil to make ceremonial paint. She also assured Lewis that the Three Forks of the Missouri were "at no great distance."

Clark set out the next morning with four men to look for the Shoshone again, hoping to obtain horses to cross the mountains to Pacific waters. He arrived at the Three Forks early on July 25, then explored the Jefferson and Madison rivers before re-

Upstream from the Gates of the Mountains the river cliffs became lower, and a few miles south of present-day Canyon Ferry,

joining the main party on the 27th, ill and with a high fever.

Lewis and the main party made camp on July 26 about seven miles down river from the Three Forks. The next morning, July


27, while continuing upstream, Lewis noted:

... the river was again closely hemned in by high Clifts of a solid limestone rock which appears to have tumbled or sunk in the

same manner as those discribed yesterday.

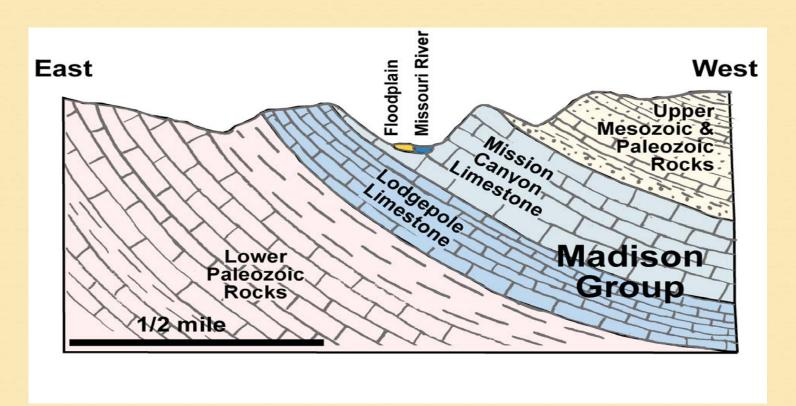
About a mile west (unstream) from Lewis's July 26 camp, limestones of the Madison Group form the outcrops along bo

About a mile west (upstream) from Lewis's July 26 camp, limestones of the Madison Group form the outcrops along both sides of the Missouri River. These limestones were deposited in a shallow sea that occupied the Rocky Mountain region during the Mississippian Period (about 325 million years ago). During the Late Cretaceous Period (about 100 to 65 million years ago), these marine rocks were folded, faulted, and uplifted by mountain-building processes.



Lewis's view looking upstream (south) on the Missouri River, July 27th, four miles north of the Three Forks.

The rocks here are tilted (dip) 40–50° to the west. It is not surprising that Lewis concluded that these rocks had been undermined by the river.



Geologic cross section showing the dipping beds that may have appeared to Lewis "to have tumbled or sunk."

Note: All photos this page by Ginette Abdo, MBMG.